

UNESCO Global Geoparks



UNESCO Global Geoparks are single, unified geographical areas where sites and landscapes of international geological significance are managed with a holistic concept of protection, education and sustainable development. Their bottom-up approach of combining conservation with sustainable development while involving local communities is becoming increasingly popular. At present, there are 127 UNESCO Global Geoparks in 35 countries. They are all institutional members of the Global Geoparks Network.

What is a UNESCO Global Geopark?

A UNESCO Global Geopark uses its geological heritage, in connection with all other aspects of the area's natural and cultural heritage, to enhance awareness and understanding of key issues facing society, such as using our earth's resources sustainably, mitigating the effects of climate change and reducing natural disasters-related risks. By raising awareness of the importance of the area' geological heritage in history and society today, UNESCO Global Geoparks give local people a sense of pride in their region and strengthen their identification with the area. The creation of innovative local enterprises, new jobs and high quality training courses is stimulated as new sources of revenue are generated through geotourism, while the geological resources of the area are protected.

A bottom-up approach

UNESCO Global Geoparks empower local communities and give them the opportunity to develop cohesive partnerships with the common goal of promoting the area's significant geological processes, features, periods of time, historical themes linked to geology, or outstanding geological beauty. UNESCO Global Geoparks are established through a bottom-up process involving all relevant local and regional stakeholders and authorities in the area (e.g. land owners, community groups, tourism providers, indigenous people, and local organizations). This process requires firm commitment by the local communities, a strong local multiple partnership with long-term public and political support, and the development of a comprehensive strategy that will meet all of the communities' goals while showcasing and protecting the area's geological heritage.



Global Geoparks Network



The Global Geoparks Network (GGN) is a non-profit and a non-governmental organization. It was initially founded in 2004 as an international partnership developed under the umbrella of UNESCO, and was officially registered as an association in 2014 subjecting to French law. The Global Geoparks Network is the official partner of UNESCO for the operation of the UNESCO Global Geoparks.

Networking and collaboration among Global Geoparks is an important component of the Global Geoparks Network.

The Global Geoparks Network also promotes networking on a regional basis.

The three regional Geoparks networks are in Asia - Pacific, Europe and Latin America and Caribbean.

The Global Geoparks Network establishes ethical standards which must be adopted and respected by Global Geoparks and Global Geopark professionals.

The Global Geoparks Network organises co-operation and mutual assistance between Global Geoparks and between Global Geopark professionals.

The Global Geoparks Network initiates and co-ordinates thematic Working Groups which will foster international co-operation is a variety of issues related with Geopark operation and activities.

The Global Geoparks Network represents, advances, and disseminates knowledge in Geodiversity management and other disciplines related to studies in Geo-conservation, Geo-tourism, Geo-education and/or the management and activities of Global Geoparks.

The objectives of the Global Geoparks Network are:

- to promote the equitable geographical establishment, development and professional management of Global Geoparks;
- to advance knowledge and understanding of the nature, function and role of Global Geoparks;
- to assist local communities to value their natural and cultural heritage;
- to preserve Earth heritage for present and future generations;
- to educate and teach the broad public about issues in geo-sciences and their relation with environmental matters and natural hazards:
- to ensure sustainable socio-economic and cultural development based on the natural (or earth) system;
- to foster multi-cultural links between heritage and conservation and the maintenance of geological and cultural diversity, using participatory schemes of partnership and management;
- to stimulate research when appropriate;
- to promote joint initiatives between Global Geoparks (e.g. communication, publications, exchange of information, twinning);



Mission

The Global Geoparks Network is the international organisation of the Global Geoparks and Global Geopark professionals which is committed to the conservation, management and communication to society of the Earth heritage as an integral part of the world's natural and cultural heritage, tangible and intangible.

Global Geoparks are tools to conserve and enhance the value of areas of geological significance in Earth history, including landscapes and geological formations, which are key witnesses to the evolution of our planet and determinants for our future and to promote sustainable development for example through geo-tourism and education. Global Geoparks promote the links between geological heritage and all other aspects of the area's natural and

cultural heritage, clearly demonstrating that geodiversity is the foundation of all ecosystems and the basis of human interaction with the landscape.



GGN Structure

The Global Geoparks Network (GGN) is a democratic international organisation and its operation is based on the decision of its members. The structure of the Global Geoparks Network includes the following bodies:

General Assembly:

The General Assembly is the legislative body of the GGN.

The General Assembly holds an ordinary session at least once every two years on the same dates and in the same place as the International Conference on Geoparks.

Executive Board:

The Executive Board is the decision making body of the GGN. It is elected by the General Assembly for a four (4)-year term of office.

It is composed: the President, two Vice-Presidents, the Treasurer, the General Secretary and eight Members.

Advisory Committee:

The Advisory Committee is the advisory body of the GGN Executive Board and the General Assembly. It consists of the Chairpersons of the National Geopark Fora / Committees, and the designated representatives of the Affiliated Organisations.

National Geopark Fora / Committees:

A National Geopark Forum or Committee, includes all the members of the GGN resident in a State. The interests of the GGN and its Members and organise activities in that State

International Committees / Task Forces / Working Groups:

The GGN Executive Board appoints committees, task forces and working groups, and defines their duties. The active Working Groups and Committees presentation in pages 10-11.

International Conference on Geoparks:

The International Conference on UNESCO Global Geoparks is taking place every two years organized by a UNESCO Global Geopark. The organisation and financing of the conference shall be the responsibility of the host country or countries. However, the GGN Executive Board shall advise on the programme planned for the conference.

Regional Geopark Networks:

Regional Geopark Networks include GGN members at a regional or continental level. Regional Geopark Networks serve for the coordination of GGN activities at a regional or continental level and as fora for the exchange of information and co-operation between UNESCO Global Geoparks and Global Geopark professionals in the region. Today three Regional Networks operate: the European Geoparks Network -EGN (since 2000), the Asian Pacific Geoparks Network - APGN (since 2007) and the Latin American and Caribbean Geoparks Network - LACGN (since 2017).

Operational Secretariat:

The Operational Secretariat, consisting of the General Secretary and other staff members, is located in the Haute Provence UNESCO Global Geopark. This is the registered office of the GGN.



GGN Executive Board

President Vice President Vice President General Secretary Treasurer Members

Zouros Nickolas, Greece Jin Xiaochi, P.R. China Komoo Ibrahim, Malaysia Martini Guy, France Rangnes Kristin, Norway

Border Melanie, United Kingdom Bremner Gail, Canada (N. America) **Burlando Mauricio**, Italy Frey Marie-Luise, Germany Melo Patricio, Brazil Ouabbas Mustapha, Morocco Watanabe Mahito, Japan Zhang Jianping, P.R. China

Observers

UNESCO Secretariat

GGN Advisory Committee Chair

Prof. P. McKeever, UNESCO Prof. S. Nakada, Japan

GGN Secretariat

Musée Promenade, Montée Bernard Dellacasagrande, 04000 Digne les Bains, France. www.globalgeoparksnetwork.org

Advisory Committee

Setsuya Nakada, Japan Chair **Vice Chair** Elizabeth Silva, Portugal

Members

Iran

Austria Heinz Kollmann, Austrian Geoparks Forum Brazil Patricio Melo, Representative of Araripe UGG Canada Godfrey Nowlan, Canadian Geoparks Committee China Yuanyuan Zheng, Chinese Geoparks Network Croatia Goran Radonic, Representative of Papuk UGG Efthimios Tsiolakis, Representative of Troodos UGG Cyprus Czech Republic Martina Paskova, Czech Republic Geoparks Council Jacob Walløe, Representative of Odsherred UGG Denmark Vesa Krökki, Representative of Rokua UGG Finland Jean-Luc Desbois, French Geoparks Committee France Escher Hartmut, German Geoparks Forum Germany

Charalambos Fassoulas, Hellenic Geoparks Forum Greece

Barnabas Korbely, Representative of Bakony-Balaton UGG Hungary Iceland Sigurður Sigursveinsson, Icelandic Geoparks Forum Hanang Samondra, Indonesian Geoparks Committee Indonesia Alireza Amrikazemi, Qeshm island UNESCO Global Geopark, Iran

Ireland Kirstin Lemon, Irish Geoparks Forum Italy Aniello Aloia, Italian Geoparks Committee Setsuya Nakada, Japanese Geoparks Committee Japan Malaysia Ibrahim Komoo, Malaysian Geoparks Committee

Mexico Carles Canet Miquel, Representative of Comarca Minera Hidalgo UGG

Mustapha Ouabbas, Representative of Mgoun UGG Morocco Netherlands **Gretha Roelfs, Representative of Hondsrug UGG**

Norway Pål Thjømøe, Norwegian National Committee for Geoheritage and Geoparks

Poland Jacek Koźma, Representative of Muskau Arch UGG Elizabeth Silva, Portuguese Geoparks Committee Portugal

Republic of Korea Soojae Lee, Korean Geoparks Committee

Alexandru Andrasanu, Representative of Hateg UGG Romania

Slovakia Ivona Cimermanová, Representative of Novohrad-Nograd UGG

Slovenia Bojan Režun, Slovenian Geoparks Forum Spain Asier Hilario, Spanish Geoparks Forum Turkey Tuncer Demir, Representative of Kula UGG Vietnam Tran Tan Van, Vietnam Geoparks Committee **United Kingdom Border Melanie**, UK Geoparks Committee

Uruguay Cesar Goso, Representative of Grutas del Palacio UGG



Regional Geopark Networks

ecognising the very strong role networking has played in the success of the Global Geoparks movement and recognizing the valuable role it plays in facilitating the sharing of experience, formation of joint initiatives and projects and the highly significant role it plays in capacity-building, the GGN encourages the strengthening of Regional Geopark Networks.

Regional Geopark Networks include GGN members at a regional or continental level.

Regional Geopark Networks serve for the coordination of GGN activities at a regional or continental level and as fora for the exchange of information and co-operation between Global Geoparks and Global Geopark professionals in the region.

The activities of Regional Geopark Networks include the organisation of Regional Geopark Conferences, workshops and seminars, capacity building activities, common projects, promotional activities and common publications.

Each Geoparks Network forms a Coordination Commission which is the governing body of the Regional Network and elects two Coordinators and an Advisory Committee according to the Regional Geoparks Network Rules of operation.

All Regional Geoparks Networks submit an Annual Report of Activities to the GGN Executive Board.

Regional Geopark Networks

- European Geoparks Network EGN www.europeangeoparks.org
- Asian Pacific Geoparks Network APGN www.asiapacificgeoparks.org
- Geoparks in Latin America and the Caribbean LACGN

Regional Geopark Conferences

- Regional Geopark Conferences organize Regional Conferences or Symposia every two years, not at the same year of the International Geoparks Conference.
- The European Geopark Network organized 14 European Geoparks Conferences since 2000. The next will be organized in Sierra Norte de Sevilla UNESCO Global Geopark, Andalucia, Spain in September 2019.
 - The Asian Pacific Geoparks Network organized 5 Symposia since 2007. The next will be organized in Indonesia in September 2019.

GGN Working Groups

GGN Working Groups, GGN Task Forces and GGN Committees have a maximum four (4) years term.

The Chairperson of each Technical Committee submits its annual report to the GGN Executive Board who reports to the General Assembly.

A GGN WG composes by 9-10 GGN Members having proven experience on the subject.

GGN WG members have broad geographical distribution.

The main goal of a GGN WG is the coordination of activities at the global level (on a specific subject), coordination of exchange of ideas and best practices, proposal of new regulations and concepts.

A GGN WG:

- encourages the activities of similar working groups at the Regional level were broad participation is welcome;
- submits to the GGN ExB an annual report of activities;
- communicates with all GGN members the activities and results:
- disseminates through GGN website information about their work to all GGN members.

GGN Working Group on Volcanic Areas

Coordinator Prof. Setsuya Nakada (Japan)

Vice coordinator Prof. **Joao Carlos Nunes** (Portugal)

Members

Andreas Shueller, Franzen, Julia, Vulkaneifel, Germany

Barnabas Korbely, Bakony - Balaton, Hungary

Qinfei Lu, Yandangshan, China

Yongchao Si, Wudalianchi, China

Yongmun Jeon, Jeju, Korea

Elena Mederos, Lanzarote, Spain

Hanang Samodra, Indonesia

Similar Regional Working Groups are established by the Regional Networks

GGN Working Group on Geo-Hazards

Coordinator Dr. Mahito Watanabe (Japan)

Vice coordinator in Dr. **Charalambos Fassoulas** (Greece) UNESCO Earth Sciences and Geo-hazards Risk Reduction Section Representative Dr. **Irina Pavlova**

Members

Noritaka Matsubara, Sanin Kaigan, Japan

Alessia Amorfini, Apuan Alps, Italy

Brynja Davíðsdóttir, Katla, Iceland

Richard Watson, Marble Arch Caves, Ireland

Alisa Chen, Huangshan, China

Fang Chen, Danxiashan UGG, China Similar Regional Working Groups are established by the Regional Networks

GGN Geological Heritage Assesment Working Group

Prof. Ibrahim Komoo, University Malaysia Terengganu (UMT), Malaysia

Prof. Xiaochi Jin, Chinese Academy of Geological Sciences, P.R. China

Dr. Kristin Rangnes, Director of Gea Norvegica UNESCO Global Geopark, Norway

Prof. Setsuya Nakada, University of Tokyo, Japan

Prof. Zhang Jianping, University of Geosciences, China

Dr. Mahito Watanabe, Geological Survey of Japan

Dr. Maurizio Burlando, Director of Beigua UNESCO Global Geopark, Italy

Dr. Marie-Luise Frey, Welterbe Grube Messel gGmbH

Prof. Patricio Melo, Universidade Regional do Cariri - URCA Reitor.

Dr. Asier Hilario, Scientific Coordinator of Basque Coast UGG

Dr. Godfrey Nowlan, Canadian Geological Survey, Canadian National Geopark Committee Chair

Soo Jae Lee, Chief Research Fellow, Korea Environment Institute (KEI) South Korea

Prof. João Carlos Carreiro Nunes, Azores University – Geosciences Department, Portugal

Prof. Alexandrou Andrasanou, University of Bucharest, Romania

Dr. Guy Martini, Director of Haute-Provence Geopark, France

Prof. Nickolas Zouros, University of Aegean, Greece



GGN Sustainable Development Goals Working Group

Members

Xiaochi Jin, China

Patricio Melo, Brazil

Jutta Weber, Germany

Elizabeth Silva, Portugal

Ibrahim Komoo, Malaysia

Mustapha Oabbas, Morocco

Kristin Rangnes, Norway

GGN Tourism Working Group

Members

Maurizio Burlando, Italy

Carlos Carvalho, Portugal

Ka Ming Yeung, Hong Kong - China

Marie-Luise Frey, Germany

Mustapha Oabbas, Morocco

Jane Fullerton, Canada

GGN Educational Working Group

Members

Marie-Luise Frey, Germany

Jianping Zhang, China

Jose Maria Barerra, Spain

Patricio Melo, Brazil

GGN Island Working Group

Members

Langkawi Island Geopark, Malaysia

Jeju Island Geopark, Korea

Hongkong Geopark, China

Oki Islands Geopark, Japan

Qeshm Island Geopark, Iran

Lesvos Island Geopark, Greece

Shetland Geopark, UK

Azores Geopark, Portugal

El Hierro Geopark, Spain

Lanzarote and Chinijo Islands Geopark, Spain



GGN Statutes & Bylaws

The Statutes of the Global Geoparks Network (GGN) is the basic document of the Organization. The internal Rules of the GGN, and the Code of Ethics define and complete these Statutes.

GGN Statutes (September 2016)

The Statutes of the Global Geoparks Network adopted in September 2014 by the GGN General Assembly in Saint John, Stone hammer UNESCO Global Geopark, Canada, having as a model the statutes of the International Council of Museums (ICOM). The Statutes of the Global Geoparks Network define the structure, operation and membership of the Organization. The GGN statutes were modified in September 2016 by the GGN General Assembly in English Riviera UNESCO Global Geopark, UK.

Members (Article 4)

The GGN has the following categories of Membership:

- 1. Institutional Members UNESCO Global Geoparks.
- 2. Individual Members Global Geopark Professionals Persons who have combined or proved professional experience in Global Geopark management (geological heritage, sustainable development, tourism development and promotion, and environmental issues).
- 3. Honorary Members Persons who have rendered exceptional services to the international Global Geopark community or to the GGN.
- 4. Cooperating Members International Organizations, institutions or persons providing substantial financial or other assistance to the GGN because of an interest in Global Geoparks and international cooperation between Global Geoparks.

http://globalgeoparksnetwork.org/wp-content/uploads/2016/07/ GGN-Association-Statutes-FINAL-SEPTEMBER-2016.pdf

• GGN Internal Rules & Regulations (September 2016)

The purpose of these Internal Rules and Regulations is to set out the rules governing the operation of the Global Geoparks Network (GGN) pursuant to its Statutes.

http://globalgeoparksnetwork.org/wp-content/uploads/2016/07/ GGN-RULES-AND-REGULATIONS-07-07-2016_.pdf

GGN Code of Ethics (September 2016)

The GGN Code of Ethics for GGN Members is a basic

document for GGN operation following the provisions of GGN Statutes.

The GGN Code of Ethics provides a means of professional self-regulation and sets minimum standards of conduct and performance to which all GGN Members throughout the world may reasonably aspire as well as a providing a statement of reasonable community expectation from the Geopark profession.

http://globalgeoparksnetwork.org/wp-content/uploads/2016/07/GLOBAL-GEOPARKS-NETWORK-CODE-OF-ETHICS-final.pdf

GGN Best Practice Awards 2018

The Global Geoparks Network (GGN) Best Practices Award aims to promote, enhance and encourage the development of innovative initiatives inside UNESCO Global Geoparks.

The award recognizes pioneering practices and initiatives that contribute to a more effective and dynamic network, set fantastic examples for others to follow and emulate, and create greater public recognition of the UNESCO Global Geoparks. The prize honors the management and / or a partner of a UNESCO Global Geopark for the pioneering nature and quality of the initiative, encouraging all the GGN members to work in the same line.

The GGN Best Practice Awards 2018 include three awards, granted by the GGN Association in partnership with the Organizing Committee of the 8th International Conference on UNESCO Global Geoparks hosted by the Adamello Brenta UNESCO Global Geopark, Italy.

The GGN Best Practices Awards 2018 are selected from a two year period of evaluation / revalidation missions (2016-2017) based on proposals submitted by the Geopark Evaluators till December 2017. Submissions for the award are only accepted from the evaluators who have observed the example of best practice during the evaluation/revalidation process in person and included details of the practice or project within the evaluation/revalidation reports. The main selection criteria are based on:

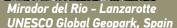
- Suitability and replication capability in other UNESCO Global Geoparks:
- Effective contribution to an increasingly better functioning of UNESCO Global Geoparks;
- $\bullet \ \, \text{The innovative nature of the best practice example (relevant, original, unique approach, etc.)}\\$

The prizes awarded consist of a diploma mentioning the example of good practice and their assignment has appropriate emphasis in all communication channels of GGN.

The three winning cases are given the opportunity will present their project in detail to the conference delegates during a special best practice session at the 8th International Conference on UNESCO Global Geoparks 2018 on September 2018.

www. globalgeoparksnetwork.org







Fangshan UNESCO Global Geopark Museum, Beijing China

12



International Conferences on UNESCO Global Geoparks

International Geopark Conference

The GGN holds an International Geoparks Conference every two years. Section The International Geoparks Conference may propose resolutions arising from its discussions for consideration by the General Assembly. Fully detailed submissions from Global Geoparks to host the conference shall be addressed to the GGN Executive Board.

When a submission has been accepted, the organisation and financing of the conference shall, subject to the other provisions, be the responsibility of the host country or countries. However, the GGN Executive Board shall advise on the programme planned for the conference.

It is the responsibility of the host country or countries that:

- 1. suitable facilities are provided for the meeting of the General Assembly;
- 2. provision shall be made for the meetings of the GGN Executive Board:
- 3. detail bids to host the conference arrangements shall be submitted to the GGN Executive Board at least two years in advance of the date of the conference. The GGN Executive Board satisfies itself that the proposals are compatible with the statutes of the GGN

A representative of the Organising Committee of the next conference is normally invited to attend the meeting of the GGN Executive Board at which the proposals are considered, and the host country shall be asked to invite a member or members of the Executive Board for consultation.

1st International Geoparks Conference Beijing 2004 (China)

2nd International Geoparks ConferenceBelfast 2006 (Northern Ireland)

3rd International Geoparks Conference

Osnabrück - TerraVita Global Geopark 2008 (Germany)

4th International Geoparks Conference

Langkawi global Geopark 2010 (Malaysia)

5th International Geoparks Conference

Shimabara - Unzen Global Geopark 2012 (Japan)

6th International UNESCO Conference on Geoparks

Saint John - Stonehammer Global Geopark 2014 (Canada)

7th International Conference on UNESCO Global Geoparks

Torquay - English Riviera UNESCO Global Geopark 2016 (UK)



The First International Conference on Geoparks

5th International UNESCO Conference on Geoparks, Shimabara, Japan

GEOPARKS 2012



Capacity building activities

The Global Geoparks Network supports a variety of capacity building activities aiming to distribute information and share best practice on Geoparks building and operation, especially in underrepresented regions. The Global Geopark Network plays an active role in nurturing partnerships and the sharing of best practice between UNESCO Global Geoparks and aspiring Geoparks.

The main GGN capacity building activities include:

The International Intensive Course on Geoparks - Lesvos

It takes place every June since 2007 on Lesvos island UNESCO Global Geopark. The Intensive Course on Geoparks is organized by the University of the Aegean with the contribution of top Geopark experts coming all over the globe. It comprises of theoretical background together with extensive fieldwork. The Intensive Course on Geoparks aims to focus on the UNESCO Global Geoparks building and operation, on Geoparks contribution on shared and sustainable outcomes related to tourism and environmental education – tying sustainability together with community pride and benefit, economic development and new employment as well as geological, natural and cultural heritage conservation and management. http://www.petrifiedforest.gr/geoparks2018

The International Intensive Course on UNESCO Global Geoparks - Beijing

It takes place every year in Beijing, organized by the China University of Geosciences Beijing. The speakers are the top international geopark experts from the UNESCO Global Geoparks Council, Global Geopark Executive Board and other institutions. The Intensive Course on Geoparks Management aims to focus on the UNESCO Global Geoparks management and operation, geo-heritage protection and conservation, geo-tourism, geo-education and sustainable local development.

Workshops and Meetings

The Global Geoparks Network supports the organization of special training courses and workshops on Geoparks in countries with few Geoparks to support the development and expansion of Geoparks in all continents.



UNESCO Global Geoparks



- 70 UNESCO Global Geoparks are forming the European Geoparks Network
- 50 UNESCO Global Geoparks are forming the Asian Pacific Geoparks Network.
- 4 UNESCO Global Geoparks are forming Geoparks in Latin America and the Caribbean.
- 2 UNESCO Global Geoparks in North America.
- 1 UNESCO Global Geoparks in Africa.

Global Geoparks Network



UNESCO Global Geoparks

127 UNESCO Global Geoparks in 33 countries



United Nations • Educational, Scientific and • Cultural Organization •



UNESCO Global Geoparks

Global Geoparks Network

International Association of Geoparks





GLOBAL GEOPARKS NETWORK

UNESCO Global Geoparks

Austria*

- 1 Styrian Eisenwurzen UNESCO Global Geopark
- 2 Carnic Alps UNESCO Global Geopark
- 3 Ore of the Alps UNESCO Global Geopark

Brazil

4 Araripe UNESCO Global Geopark

Canada

- 5 Stonehammer UNESCO Global Geopark
- 6 Tumbler Ridge UNESCO Global Geopark

China

- 7 Danxiashan UNESCO Global Geopark
- 8 Zhangjiajie UNESCO Global Geopark
- 9 Yuntaishan UNESCO Global Geopark
- 10 Wudalianchi UNESCO Global Geopark
- 11 Songshan UNESCO Global Geopark
- 12 Shilin UNESCO Global Geopark
- 13 Huangshan UNESCO Global Geopark
- 14 Lushan UNESCO Global Geopark
- 15 Hexigten UNESCO Global Geopark
- 16 Taining UNESCO Global Geopark
- 17 Xingwen UNESCO Global Geopark
- 18 Yandangshan UNESCO Global Geopark
- 19 Jingpohu UNESCO Global Geopark
- 20 Leiqiong UNESCO Global Geopark
- 21 Taishan UNESCO Global Geopark
- 22 Wangwushan-Daimeishan UNESCO Global Geopark
- 23 Fangshan UNESCO Global Geopark24 Funiushan UNESCO Global Geopark
- 25 Zigong UNESCO Global Geopark
- 26 Longhushan UNESCO Global Geopark
- 27 Alxa Desert UNESCO Global Geopark
- 28 Qinling Zhongnanshan UNESCO Global Geopark
- 29 Ningde UNESCO Global Geopark
- 30 Leye Fengshan UNESCO Global Geopark
- 31 Tianzhushan UNESCO Global Geopark
- 32 Hong Kong UNESCO Global Geopark
- 33 Sangingshan UNESCO Global Geopark
- 34 Shennongjia UNESCO Global Geopark
- 35 Yanging UNESCO Global Geopark
- 36 Mount Kunlun UNESCO Global Geopark
- 37 Dali-Cangshan UNESCO Global Geopark
- 38 Dunhuang UNESCO Global Geopark
- 39 Zhijindong Cave UNESCO Global Geopark
- 40 Arxan UNESCO Global Geopark
- 41 Keketuohai UNESCO Global Geopark

Croatia

42 Papuk UNESCO Global Geopark

Cyprus

43 Troodos UNESCO Global Geopark

Czech Republic

44 Bohemian Paradise UNESCO Global Geopark

Denmark

45 Odsherred UNESCO Global Geopark

Finland

46 Rokua UNESCO Global Geopark

France

- 47 Haute-Provence UNESCO Global Geopark
- 48 Luberon UNESCO Global Geopark
- 49 Massif des Bauges UNESCO Global Geopark
- 50 Chablais UNESCO Global Geopark
- 51 Monts d'Ardèche UNESCO Global Geopark
- 52 Causses du Quercy UNESCO Global Geopark

Germany

- 53 Vulkaneifel UNESCO Global Geopark
- 54 TERRA.vita UNESCO Global Geopark
- 55 Bergstraße-Odenwald UNESCO Global Geopark
- 56 Swabian Alb UNESCO Global Geopark
- 57 Harz, Braunschweiger Land UNESCO Global Geopark

Greece

- 58 Lesvos Island UNESCO Global Geopark
- 59 Psiloritis UNESCO Global Geopark
- 60 Chelmos Vouraikos UNESCO Global Geopark
- 61 Vikos Aoos UNESCO Global Geopark
- 62 Sitia UNESCO Global Geopark

Hungary*

Bakony-Balaton UNESCO Global Geopark

Iceland

- 64 Katla UNESCO Global Geopark
- 65 Reykjanes UNESCO Global Geopark

Indonesia

- 66 Batur UNESCO Global Geopark
- 67 Gunung Sewu UNESCO Global Geopark

Iran (Islamic Republic of)

68 Qeshm Island UNESCO Global Geopark

Ireland*

- 69 Copper Coast UNESCO Global Geopark
- 70 Burren & Cliffs of Moher UNESCO Global Geopark

Italy

- 71 Madonie UNESCO Global Geopark
- 72 Beigua UNESCO Global Geopark
- 73 Parco Geominerario della Sardegna UNESCO Global Geopark
- 74 Rocca di Cerere UNESCO Global Geopark
- 75 Adamello-Brenta UNESCO Global Geopark
- 76 Cilento, Vallo di Diano e Alburni UNESCO Global Geopark
- 77 Tuscan Mining Park UNESCO Global Geopark
- 78 Alpi Apuani UNESCO Global Geopark
- 79 Sesia Val Grande UNESCO Global Geopark
- 80 Pollino UNESCO Global Geopark

Japan

- 81 Itoigawa UNESCO Global Geopark
- 82 Unzen Volcanic Area UNESCO Global Geopark
- 83 Toya Usu UNESCO Global Geopark
- 84 San'in Kaigan UNESCO Global Geopark
- 85 Muroto UNESCO Global Geopark
- 86 Oki Islands UNESCO Global Geopark
- 87 Aso UNESCO Global Geopark
- 88 Mt. Apoi UNESCO Global Geopark

Malaysia

89 Langkawi UNESCO Global Geopark

Mexico

- 90 Comarca Minera, Hidalgo UNESCO Global Geopark
- 91 Mixteca Alta, Oaxaca UNESCO Global Geopark

Morocco

92 M'Goun UNESCO Global Geopark

Netherlands

93 De Hondsrug UNESCO Global Geopark

Norway

- 94 Gea Norvegica UNESCO Global Geopark
- 95 Magma UNESCO Global Geopark

Poland*

Portugal

- 96 Naturtejo da Meseta Meridional UNESCO Global Geopark
- 97 Arouca UNESCO Global Geopark
- 98 Açores UNESCO Global Geopark
- 99 Terras de Cavaleiros UNESCO Global Geopark

Republic of Korea

- 100 Jeju UNESCO Global Geopark
- 101 Cheongsong UNESCO Global Geopark

Romania

Global Geoparks Network

102 Hateg UNESCO Global Geopark

Slovakia

Slovenia*

103 Idrija UNESCO Global Geopark

Spain

- 104 Cabo de Gata-Níjar UNESCO Global Geopark
- 105 Sierras Subbéticas UNESCO Global Geopark
- 106 Sobrarbe-Pirineos UNESCO Global Geopark
- 107 Basque Coast UNESCO Global Geopark
- 108 Sierra Norte de Sevilla UNESCO Global Geopark
- 109 Villuercas Ibores Jara UNESCO Global Geopark
- 110 Central Catalonia UNESCO Global Geopark111 Molina & Alto Tajo UNESCO Global Geopark
- 112 El Hierro UNESCO Global Geopark
- 113 Lanzarote and Chinijo Islands UNESCO Global Geopark
- 114 Las Loras UNESCO Global Geopark

Tuelcov

115 Kula Volcanic UNESCO Global Geopark

United Kingdom of Great Britain

and Northern Ireland*

- 116 North Pennines AONB UNESCO Global Geopark
- 117 North-West Highlands UNESCO Global Geopark
- 118 Fforest Fawr UNESCO Global Geopark
- 119 English Riviera UNESCO Global Geopark120 GeoMôn UNESCO Global Geopark
- 121 Shetland UNESCO Global Geopark

Uruguay

122 Grutas del Palacio UNESCO Global Geopark

Viet Nam

123 Dong Van Karst Plateau UNESCO Global Geopark

* List of transnational UNESCO Global Geoparks

Austria & Slovenia

Germany & Poland

124 Karawanken / Karavanke UNESCO Global Geopark

125 Muskauer Faltenbogen / Łuk Mużakowa

Hungary & Slovakia

126 Novohrad-Nógrád UNESCO Global Geopark Ireland & United Kingdom of Great Britain

UNESCO Global Geopark

and Northern Ireland

127 Marble Arch Caves UNESCO Global Geopark

Top 16 Focus Areas

Geological Heritage Conservation



TERRA.vita UNESCO Global Geopark, Germany

UNESCO Global Geoparks are areas that use the concept of sustainability, value the heritage of Mother Earth and recognize the need to protect it.

The defining geological sites in UNESCO Global Geoparks are protected by indigenous, local, regional and/or national law and management authorities, in cooperation with the appropriate agencies, which allow for the necessary monitoring and maintenance of these sites.

A UNESCO Global Geopark develops, experiments and enhances methods for preserving the geological heritage.

The Global Geoparks Network is developing partnerships among UNESCO Global Geoparks for sharing best practice and know-how on the protection, conservation and rational management of the geological heritage sites.

Geological Hazard Risk Reduction

UNESCO Global Geoparks promote awareness of geological hazards, including volcanoes, earthquakes and tsunamis. Through educational activities for the local people and visitors many UNESCO Global Geoparks give information on the source of geological hazards and ways to reduce their impact including disaster response strategies. These efforts build important capacity and contribute to building more resilient communities that have the knowledge and skills to effectively respond to potential geological

The Global Geoparks Network working group on Geo-hazards coordinates common activities and helps preparing disaster mitigation strategies among Geoparks.



Katla UNESCO Global Geopark, Iceland

Climate Change Understanding

UNESCO Global Geoparks hold records of past climate change and are educators on current climate change as well as adopting a best practice approach to utilising renewable energy and employing the best standards of "green tourism."

UNESCO Global Geoparks serve as outdoor museums on the effects of past and current climate change thus giving the opportunity to show visitors how climate change can affect our environment, and raise awareness on the potential impact of climate change on the region, and provide the local communities with the knowledge to mitigate and adapt to the potential effects of climate change.



Tumbler Ridge UNESCO Global Geopark, Canada

Natural Resources Wise Use



Odsherred UNESCO Global Geopark, Denmark

The history of mankind and civilization is based on the resources exploited from Earth's crust. The development of modern societies is limited by the consequences of depletion of natural resources

UNESCO Global Geoparks inform people about the sustainable use and need for natural resources, while at the same time promoting respect for the environment and the integrity of the landscape.

Biodiversity Protection



Shetland UNESCO Global Geopark, UK

UNESCO Global Geoparks are areas where the analysis of specific interactions between the lithosphere and biosphere provides an integrated concept of the role of the geological environment in the evolution of the biosphere. Geopark activities and projects are important in order to raise awareness on the relationship between the geological environment and modern ecosystems and their rational


Culture Heritage Enhancement

In many countries emblematic geosites are considered as sacred places. Since ancient times, sacred sites have had a mysterious allure for billions of people around the world. Legends and contemporary reports tell of extraordinary experiences people have had while visiting these places. Different sacred sites have the power to heal the body, enlighten the mind and inspire the heart. People built in such places temples and monasteries. UNESCO Global Geoparks host some important sacred places emphasizing the connection between specific landscapes and land-forms with mythology, archaeology and history.

UNESCO Global Geoparks are fundamentally about people and about exploring and celebrating the links between our communities and the Earth. The Earth has shaped who we are: it has shaped our farming practices, the building materials and methods we have used for our homes, even our mythology, folklore and folk traditions.

UNESCO Global Geoparks therefore engage in a range of activities to celebrate these links

Many UNESCO Global Geoparks have strong links to the arts communities where the synergy released by bringing science and the arts together can yield surprising results.



Yanqing UNESCO Global Geopark, China

Education for Sustainability

UNESCO Global Geoparks develop and operate educational activities for all ages to spread awareness of our geological heritage and its links to other aspects of our natural, cultural and intangible heritages.

UNESCO Global
Geoparks offer educational
programmes for schools
or offer special activities
for children through
"Summer camps", "Kids
Clubs" or special "Fossil Fun
Activities".

UNESCO Global Geoparks also offer education, both formal and informal, for adults and retired people.



Zhijindong Cave UNESCO Global Geopark, China

Science & Research




Ore of the Alps UNESCO Global Geopark, Austria

UNESCO Global Geoparks are special areas where the geological heritage, or geodiversity, is of international importance. Thus Geoparks are interesting to implement results of scientific research in the field of geoconservation, tourism and sustainable local development.

UNESCO Global Geoparks are encouraged to work with academic and research institutions to engage in active scientific research in the Earth Sciences, and other disciplines as appropriate, to advance our knowledge about the Earth and its processes.

A UNESCO Global Geopark is an active laboratory where people can become engaged in science from the highest academic research level to the level of the curious visitor

Responsible Tourism



UNESCO Global Geoparks create infrastructure and activities to support visitor's access and interpretation of the Geological heritage as well as the development of sustainable tourism activities in the Geopark territory.

UNESCO Global Geoparks promote themselves as sustainable tourism destinations offering a diversity of guided field walks and nature tourism activities, authentic experience and local gastronomy.

The Global Geoparks
Network became a gold
partner of the World Tourism
Organization (UNWTO) in 2017
to support the celebration
of the International Year
of sustainable Tourism for
development.

Qeshm UNESCO Global Geopark, Iran

Capacity Building Activities

UNESCO Global Geoparks also offer training courses and capacity building activities for local stakeholders and young unemployed people who can then, in turn, support Geopark activities and operation.

The Global Geoparks Network in collaboration with UNESCO organizes International Training Courses on Geoparks for Geopark staff and your scientists, supporting the development of Geoparks in many countries especially in Regions with less number of UNESCO Global Geoparks.



English Riviera UNESCO Global Geopark, UK

Employment




Styrian Eisenwurzen UNESCO Global Geopark, Austria

UNESCO Global Geoparks are a platform for the development, nurturing and promotion of local cottage industry and craft products.

UNESCO Global Geoparks are contributing for the sustainable development of rural areas hosting significant geological heritage sites through the creation of new enterprises and the employment of young people in their territories

Sustainable Development



UNESCO Global Geoparks are engaging with local people and respecting their traditional way of life in a way that empowers them and respects their human rights and dignity.

Unless a UNESCO Global Geopark has the support of local people it will not succeed.

A UNESCO Global Geopark should have an active role in the economic development of its territory through enhancement of a general image linked to the geological heritage and the development of sustainable tourism. A Geopark has direct impact on the territory by influencing its inhabitants' living conditions and environment. The objective is to enable the inhabitants to re-appropriate the values of the territory's heritage and actively participate in the territory's cultural revitalization as a whole.

UNESCO Global Geopark status does not imply restrictions on any economic activity inside a UNESCO Global Geopark where that activity complies with indigenous, local, regional and/or national legislation.

De Hondsrug UNESCO Global Geopark, Netherlands

Women Empower



or through the
development of women's
cooperatives.
In some UNESCO
Global Geoparks
women's cooperatives

UNESCO Global Geoparks have a strong emphasis on empowering women whether through focused education programmes

Global Geoparks women's cooperatives also provide an opportunity for women to obtain additional income in their own area and on their own terms.

Gunung Sewu UNESCO Global Geopark, Indonesia

Local and Indigenous Knowledge

UNESCO Global Geoparks actively involve local and indigenous peoples, preserving and celebrating their culture. By involving local and indigenous communities, UNESCO Global Geoparks recognize the importance of these communities, their culture and the link between these communities and their land. It is one of the criteria of UNESCO Global Geoparks that local and indigenous knowledge, practice and management systems, alongside science, are included in the planning and management of the area.



San'in Kaigan UNESCO Global Geopark, Japan

Networking



Asian Pacific Geoparks Network Coordination Committee Meeting in Sannin-Kaigan UNESCO Global Geopark, Japan

Networking is one of the core principles of Geoparks. Networking strongly contributes to the success of the Geoparks movement and plays a valuable role in facilitating the sharing of experience, quality management, formation of joint initiatives and projects and capacity-building.

The Global Geopark Network and its Regional Geopark Networks offer a global platform of cooperation and exchange of best practice between UNESCO Global Geoparks.

Monitoring and Evaluation




Massif des Bauges UNESCO Global Geopark, France

In order to ensure the continuing high quality of UNESCO Global Geoparks, including the quality of the management of each UNESCO Global Geopark, the status of each UNESCO Global Geopark is subject to a thorough revalidation every 4 years.

The Global Geoparks Network is supporting the Geopark evaluation and revalidation process by providing the experts for the evaluation missions and maintaining the roster of evaluators.

28





The Director General of the World Tourism Organization Mr T. Rifai delivered a message at the opening ceremony of the 14th European Geoparks Conference held in Azores UGG.

GGN Partnership with World Tourism Organization

International Year of Sustainable Tourism for Develeopment





The United Nations (UN) has declared 2017 as the International Year of Sustainable Tourism for Development. The resolution, recognizes the importance of international tourism, and particularly of the designation of an international year of sustainable tourism for development, in fostering better understanding among peoples everywhere, in leading to a greater awareness of the rich heritage of various civilizations and in bringing about a better appreciation of the inherent values of different cultures, thereby contributing to the strengthening of peace in the world. The International Year (IYST 2017) aims to raise awareness on the contribution of sustainable tourism to development among decision-makers and the public, while mobilizing all stakeholders to work together in making tourism a catalyst for positive change.

The Global Geoparks Network Executive Board decided to become partner of the International Year of Sustainable Tourism for Development, 2017 (IY2017), following the decision on the GGN Strategic Plan 2017-2020 agreed at of the 1st Ordinary General Assembly of GGN in the English Riviera UNESCO Global Geopark in September 2016.

The main goal of their partnership is to promote UNESCO Global Geoparks as sustainable tourism destinations to the International Tourism market, to promote Geoparks and build new links with the tourism market, raise the profile and visibility of the UNESCO Global Geoparks among the main players in tourism industry, to promote Geoparks collectively through this UNITED NATIONS' initiative operated by the World Tourism Organization.



Geoparks fair at the 5th APGN Symposium - Zhijindong Cave UNESCO Global Geopark

Tourist Fairs

The GGN participates every year in international tourism fairs such as ITB Berlin and Fitur Madrid, promoting Geoparks in the global tourism market.

The GGN's participation main goal is to underline that the UNESCO Global Geoparks provide an international framework for cooperation and broad stakeholder engagement on shared and sustainable outcomes related to tourism, tying sustainability together with community pride and benefit, economic development and new employment as well as geological, natural and cultural heritage conservation.

Through the participation in the tourism fairs, the Global Geoparks Network comes in contact with thousands of businessmen working in the travel industry, tour operators, operators, visitors, journalists, official missions from all over the world who participate in the exhibitions in order to discover the latest developments in the travel industry.

The participation of the Geoparks is common and includes the presentation of individual exhibits, new brochures and local products in a special stand.

The Geoparks inform tourism professionals, tourists and visitors of the fair about the opportunities for visiting and the geotourism activities organized by the Geoparks. At the same time, Geoparks participate in press conferences as well as in special events organized and displaying Geoparks as unique tourist quality destinations.







Geopark Stand in FITUR Madrid 2018

32 33

Communication Tools

\ /arious tools are currently being used to make sure the GGN gets the publicity it needs. These tools involve the following: The **GGN Newsletter**, which is published three times a year by the GGN Office in Beijing, is providing information on GGN activities as well as the activities of the individual UNESCO Global Geoparks. It provides another mode of publicity through its distribution to GGN Conferences, GGN Training Courses, International Tourism Fairs, Geopark partner organizations as well as schools and universities.


GGN Website:

www.globalgeoparksnetwork.org www.globalgeopark.org

For communication with its members and the public at large, the GGN now offers attractive and up-to-date websites which showcase GGN's philosophy, structures, activities and promotional tools as well as all the UNESCO Global Geoparks, their activities and facilities.

GGN Brochure

The brochure provides the GGN map and members list and is distributed in GGN and UNESCO events and Tourism Fairs.





2016 - Issue 1 http://www.globalgeopark. org/UploadFiles/2016_10_12/ GGN_Newsletter_2016_ ISSUE1.pdf



2016 - Issue 2 http://www.globalgeopark. org/UploadFiles/2017_1_13/ GGN%20Newsletter%20 2016%20ISSUE%202_ final%20.pdf



2017 - Issue 1 http://www.globalgeopark. org/UploadFiles/2017_6_22/ GGN_Newsletter_2017_ Issue_1.pdf




2017 - Issue 2 http://www.globalgeopark.org/ UploadFiles/2017_9_28/2017_ GGN_Newsletter_ISSUE_2.pdf

GGN Conference Proceedings

2016 - 7th International Conference on UNESCO Global Geoparks held in English Riviera UNESCO Global Geopark, United Kingdom 2014 - 6th International Unesco Conference on Global Geoparks held in Saint John New Brunswick, Canada













www. globalgeoparksnetwork.org

GGN Communication Committee

Nickolas Zouros **GGN President Guy Martini GGN** General Secretary Burlando Maurizio, Italy GGN Calendar of Events **Duarte Antonio**, Portugal **EGN Newsletter APGN Information Dissemination** Furusawa Kana, Japan Irazabal Diego, Uruguay South America Korbely Barnabas, Hungary **EGN Progress Reporting** Lemon Kirstin, Ireland **EGN Social Networks** Mpatsios Dimitris, Greece GGN Association Website Ramsey Tony, UK EGN Magazine China Social Networks Li Sun, China Watanabe Mahito, Japan **GGN Annual Reports** Waters Sara, Canada North America Weber Jutta, Germany **EGN Newsletter** Yuan Zheng, China GGN Website and GGN Newsletter This publication has been printed in 15.000 copies with resources provided by the Global Geoparks Network www.globalgeoparksnetwork.org

Printed in Lesvos island UNESCO Global Geopark, GREECE by Epikoinonia S.A.

Photos: Global Geoparks Network archive unless otherwise indicated

Copyright: The magazine and all the contributions and illustrations contained therein are protected by copyright. No part of this magazine may be copied or reproduced without the written approval of the publishers. This also includes commercial reproduction as an electronic data base and copying on cd rom. © 2018









ADAMELLO BRENTA GEOPARK

Madonna di Campiglio - Italy

8th International Conference on Unesco Global Geoparks

8-14 SEPTEMBER 2018





Under the patronage of UNESCO